

# CITY MANAGER'S OFFICE

### Erjeta Diamanti, Budget Analyst

E: erjeta.diamanti@copbfl.com | P: 954.786.4065 | F: 954.786.4504

#### Memorandum

DATE:

September 28, 2016

TO:

Mayor, Vice Mayor and City Commissioners

FROM:

Erjeta Diamanti, Budget Analyst

VIA:

Brian Donovan, Deputy City Manager

RE:

Pompano Beach Community Bus Recommended Modifications to Blue and Red Routes

#### Mayor, Vice Mayor and City Commissioners,

The purpose of this memo is to allow you to review the proposed changes associated with the Blue and Red Community Bus Program Routes. The Budget Office has received several requests from our residents and businesses to modify both the Blue and Red Routes. In order to better serve their transportation needs, the City and Broward County Transit (BCT) worked together to evaluate both routes and provide recommendations. There is no financial impact associated with the recommended changes. Attached you will find the existing maps and the proposed maps where the modifications described below are illustrated:

#### > Blue Route modifications include:

- Festival Flea Market and the loop road-segment from NW 6th Avenue to NW 15th Street back to MLK Blvd. will be eliminated from the Blue Route and will be added to the Red Route.
- 2. Saint Joseph Manor, an assisted living facility, located at 1220 NW 6th Avenue will be added to both routes.
- Tri-Rail Station will be added to the Blue Route.
- 4. Blount Road will be served at 4:42 p.m.
- 5. Hours of operation will change from 8:40 a.m. 4:37 p.m. to 9:05 a.m. 5:02 p.m.

#### > Red Route modifications include:

- Festival Flea Market and the loop road-segment from NW 6th Avenue to NW 15th Street back to MLK Blvd., were eliminated from the Blue Route and they are added to the Red Route.
- 2. Oak Clubhouse Building and Parking Lot of Building #52 on Palm Aire Blvd. North stops will be eliminated from the proposed Red Route.
- Westbound MLK Blvd. from NW 7th Ave to NW 13th Avenue will not be covered on the proposed Red Route.
   This segment-street is mostly industrial with commercial buildings and no records of ridership from the data collection sheet. However, eastbound direction will be covered as shown on the map.
- Serving Isle Casino as a bus stop.
- 5. Hours of operation will remain the same from 9:00 a.m. 4:57 p.m.

pompanobeachfl.gov

100 West Atlantic Boulevard | Rompano Beach, FL 55060 | Phone, 954-766, 4600



# CITY MANAGER'S OFFICE

### Erjeta Diamanti, Budget Analyst

E: erjeta.diamanti@copbfl.com | P: 954.786.4065 | F: 954.786.4504

If the Commission gives consent to the proposed changes, then the City will need to fist hold a public meeting to garner feedback from our residents and businesses. After holding the public meeting, the City will then need to hold a public hearing to adopt the proposed changes. Please note that, date, time and location for both the public meeting and hearing have yet to be set, that will be coordinated with BCT, and the Commission will be properly notified.

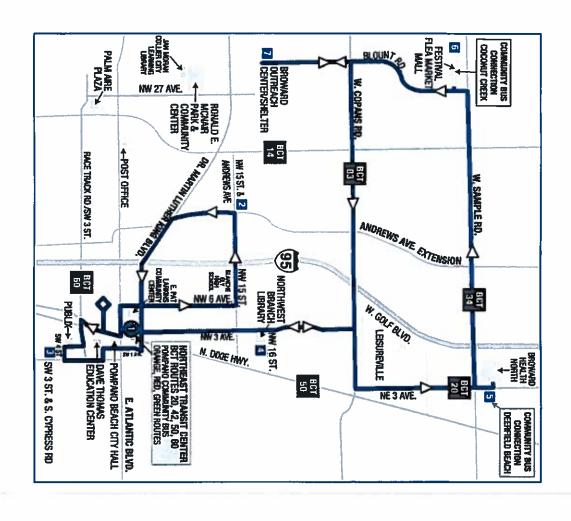
If you have any questions, please feel free to contact me at (954) 786-4065.

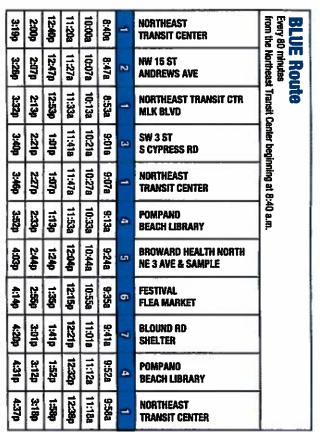
Best Regards,

Erjeta Diamanti, Budget Analyst

**Budget Office** 

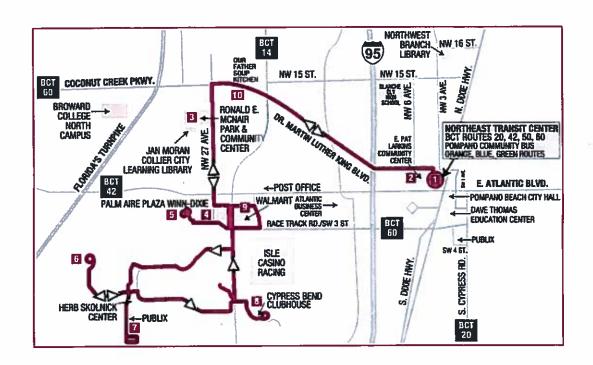
City of Pompano Beach





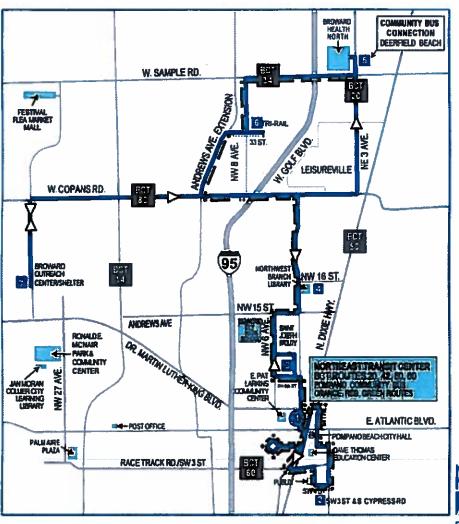


Bold type indicates PM hours.





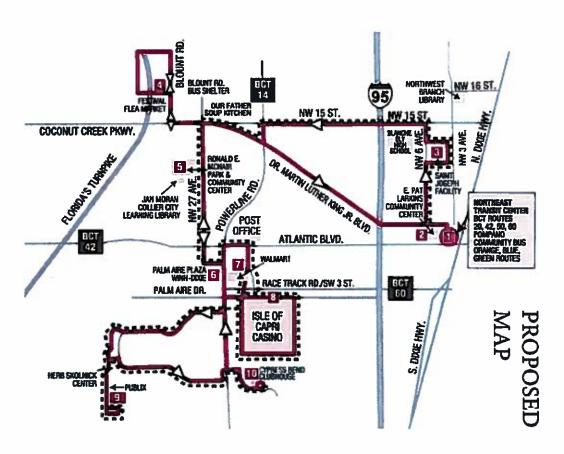
RED Route Every 68 minutes from the Northeast Transit Center beginning at 9:00 a.m.													
NORTHEAST Transit center	E. PAT Larkins center	MCMAIR CENTER JAN MORAN LIBRARY	PALM ATRE PLAZA WINN-DIXIE	PALM AIRE BLVD N N COURSE OR	OAKS CLUBHOUSE	PALM AIRE PUBLIX	CYPRESS BEND CLUBHOUSE	ATLANTIC BLVD POWERLINE RD WAL MART	PALM AIRE PLAZA WINN-DIXIE	MCNAIR CENTER JAN MORAN LIBRARY	OUR FATHER Soup Kitchen	E. PAT Larkins center	NONTHEAST Transit center
1	2	3	4	5	6	7	8	9	4	3	10	2	1
9:00a	9:02a	9:14a	9:19a	9:22a	9:27a	9:32a	9:37a	9:42a	9:46a	9:52a	9:58a	10:04a	10:08a
10:08a	10:10a	10:22a	10:27a	10:30a	10:35a	10:40a	10:45a	10:50a	10:54a	11:00a	11:06a	11:12a	11:14a
11:16a	11:188	11:30a	11:35a	11:38a	11:43a	11:48a	11:53a	11:58a	12:02p	12:08p	12:14p	12:20p	12:22p
12:24p	12:26p	12:38p	12:43p	12:46p	12:51p	12:56p	1:01p	1:06p	1:10p	1:16p	1:22p	1:28p	1:30p
1:34p	1:36p	1:48p	1:53p	1:56p	2:01p	2:06р	2:11p	2:16p	2:20p	2:260	2:32p	2:38p	2:40p
2:42p	2:44p	2:56p	3:01p	3:04p	3:09p	3:14p	3:1 <b>9</b> p	3:24p	3:28p	3:34p	3:40p	3:46p	3:48p
3:51p	3:53p	4:05p	4:10p	4:13p	4:18p	4:23p	4:28p	4:33p	4:37p	4:43p	4:49p	4:55p	4:57p



PROPOSED MAP



BLUE Route Blacktimes are for dotted black line route  Boldtype indicates Philippus.											
NORTHEAST TRANSIT CENTER	SW1ST&S CYPRESS RD	NORTHEAST TRANSIT CENTER SAINT JOSEPH FACILITY		POMPANOBEACH LIBRARY	NORTH BROWARD HOSPITAL NE 3 AVE & SAMPLE	TCRA SAMPLE RD TRI-RAIL	BLOUNTROSHELTER	POMPANOBEACH LIBRARY	SAINT JOSEPH FACILITY	NORTHEAST TRANSIT CENTER	
1	2	1	3	4	5	6	7	4	3	1	
9:05a	9:18a	9:24a	9:29a	9:34a	9:45a	9:53a		10:00a	10:05a	10:10a	
10:10a	10:19a	10:25a	10:30a	10:35a	10:46a	10:52a	11:00a	11:09a	11:15a	11:20a	
11:20a	11:33a	11:39a	11:44a	11:49a	12:00p	12:08p		12:15p	12:20p	12:25p	
12:25p	12:38p	12:44p	12:49p	12:54p	1:05p	1:13p		1:20p	1:25p	1:30p	
1:30p	1:39p	1:45p	1:50p	1:55p	2:06p	2:12p	2:20p	2:29p	2:35p	2:40p	
2:45p	2:58p	3:04p	3:09p	3:14p	3:25p	3:33p		3:40p	3:45p	3:50p	
3:52p	4:01p	4:07p	4:12p	4:17p	4:28p	4:34p	4:42p	4:51p	4:57p	5:02p	





RED Route Black times are for dotted black line route													
NONTHEAST Transit center	PAT LARKINS CENTER	SAMT JOSEPH FACILITY	FESTIVAL FLEA MARKET	HCHAIR CENTER & JAN INDRAN LIBRARY	PALIA AIRE PLAZA WINN-DOCIE	ATLANTIC BLYD & POWERLINE RD WAL MART	isle of Caphi Cashio	PALM AIRE PUBLIX	CYPRESS BEND CLUBHOUSE	PALM AIRE PLAZA WIRIN-DIXIE	MCNAJR CENTER & JAN MORAN LIBRARY	PAT LANGINS CENTER	MORTHEAST Transit center
1	2	3	4	5	6	7	8	9	10	6	5	2	1
9:00a	9:02a	9:11a	9:21a	9:30a	9:35a	9:39a	9·42a	9:47a	9:52a	9:56a	10:01a	10:08a	10:10a
10:13a	10:15a	10:21a		10:31a	10:36a	10:40a	10:43a	10:48a	10:53a	10:58a	11:03a	11:11a	11:13a
11:16a	11:18a	11:27a	11:37a	11:48a	11:51a	11:55a	11:58a	12:03p	12:08p	12:12p	12:17p	12:24p	12:26p
12:29p	12:31p	12:37p		12:47p	12:52p	12:56p	12:5 <b>9</b> p	1:04p	1:09p	1:14p	1:19p	1:27p	1:29p
1:32p	1:34p	1:43p	1:53p	2:02p	2:07p	2:11p	2:14p	2:19p	2:24p	2:28p	2:33p	2:40p	2:42p
2:45p	2:47p	2:53p	7 17 18 18	3:03p	3:08p	3:12p	3:15p	3:20p	3:25p	3:30p	3:3 <b>5</b> p	3:43p	3:45p
3:47p	3:49p	3:58p	4:06p	4:17p	4:22p	4:26p	4:29p	4:34p	4:39p	4:43p	4:48p	4:55p	4:57p

**Bold type** indicates PM hours.