

Staff Report

File #: LN-140

PLANNING AND ZONING BOARD/LOCAL PLANNING AGENCY Meeting Date: JUNE 23, 2021

HILLSBORO LIGHT TOWERS AND THE CLARIDGE CONDOMINIUM LUPA

Request:	Land Use Plan Map Correction
P&Z#	21-92000001
Owner:	Hillsboro Light Tower Inc & The Claridge of Pompano Condominium Inc.
Project Location:	1340 S. Ocean Blvd. & 2639 N. Riverside Dr.
Folio Number:	Multiple Folios
Land Use Designation:	C (Commercial)
Zoning District:	B-2 (Community Business) & B-3 (General Business)
Commission District:	1
Agent:	Jean Dolan (954-786-4045)
Project Planner:	Jean Dolan (954-786-4045 / Jean.dolan@copbfl.com)

Summary:

A. Request

The City of Pompano Beach is using the small-scale amendment process to correct the underlying land use for the Hillsboro Light Towers and The Claridge condominiums built in 1972-73 in an underlying commercial land use category. Hillsboro Light Towers is located at 2639 North Riverside Drive and The Claridge Condominium is located at 1340 South Ocean Boulevard. Neither the City or County have been able to identify how these residential buildings were built in the commercial land use category which has been these properties' designation for as far back as the records are available (1977). Since this incorrect land use designation is causing problems for the property owners when transferring and insuring their condo units, the City is moving forward to correct the erroneous land use designation on both the City and County Land Use Plans.

The Claridge has 198 units on approximately 3.2 gross acres for a gross density of 62 du/acre and Hillsboro Light Towers has 72 units on approximately 1.1 gross acres for a gross density of 71 du/acre. The City intends to propose a fixed number of units in a dashed line to allow only the number of units that exist to be entitled via the corrected residential land use designation.

B. Existing Development versus a Change in Entitlements

Typically, a land use plan amendment will change the underlying land use to enable new development to

File #: LN-140

proceed. In this case, the change in the land use category from Commercial to a Residential category will make the existing use conforming and enable it to be rebuilt as a conforming use if it is ever destroyed in a natural disaster or sold for redevelopment. The result of this map correction, therefore, is to maintain the current residential uses of the properties and ensure that the public facility impacts they have been generating for nearly 50 years, remain the same.

That said, if we look at the properties' redevelopment potential based on the current Commercial land use designation, the difference between what could be built if the two condo buildings were replaced with commercial buildings is shown in the following table.

Type of Use	Current Entitlements (Incorrect Designation)	Proposed Entitlements (Correct Designation)	Correction in Entitlements
Hillsboro Light Towers			
Commercial/Commerce ⁽¹⁾	287,496 SF		-287,496 SF
Residential		72 units	No change from existing use: 72 units
The Claridge			
Commercial/Commerce ⁽¹⁾	836,352 SF		-836,352 SF
Residential		198 units	No change from existing use: 198 units

CURRENT AND PROPOSED ENTITLEMENTS

(1) City's Future Land Use Element Policy 01.07.17 establishes commercial intensity at 60% lot coverage and 105 feet in height (10 stories) which is an FAR of 6.

If these two properties were redeveloped in a commercial use, it would most likely be a condo-hotel use. Based on a recent approval in Pompano (Pure Residences) and the 105 foot (10-story) maximum height for these two properties under the current B-3 zoning, it appears that condo-hotel could be built at approximately 110 rooms/units per acre. This multiplier was used to determine the intensity of these two sites if they were built as condo-hotel. Using these assumptions, the condo-hotel use would result in 121 units on the Hillsboro Light Towers location and up to 352 units at The Claridge location. This use, therefore, would be more intense than the current residential uses and would generate more public facility impacts in nearly every category (excluding park and school demand).

C. Rationale for the Proposed Amendment

The purpose for this amendment is to correct the land use designation so the residential condominiums are permitted by right and can be rebuilt after a natural disaster.

D. Surrounding Land Uses

The future land use designations and existing uses of the properties immediately surrounding the two subject properties are summarized as follows:

Adjacent Existing Uses and City Land Use Map Designations

File #: LN-140

Properties	North	South	East	West
Hillsboro Light Towers Residential/Commercial	Marina/Commercial	Vacant/ Irregular 35.7 du/ac	Park/Commercia I	Intracoastal/ Water
Claridge Condominium Residential/Commercial	Residential/MH 25	Vacant/H 46	Atlantic Ocean	Residential/H 46

The official correction of the land use map to allow a continuation of the existing residential uses is compatible with existing adjacent uses.

E. Impact Analysis

If these properties were rebuilt as commercial uses, they would generate higher impacts in every public facility category except for park and school demand since the visitors to condo-hotels (or other tenants) are not considered "residents" that create impacts on local parks and schools. Since any impact these properties generate on public facilities and services have been happening for nearly 50 years, the correction of the land use designation will have no impact on the infrastructure system that has already been serving that demand.

F. Consistency with Goals, Objectives and Policies of the City's Land Use Plan

This is a map correction, not a land use change that creates entitlements that are different from existing uses. The Comprehensive Plan goals, objectives and policies do not address this type of corrective amendment.

Staff Conditions:

Alternative Motions

- (1) Motion to recommend approval of the proposed Future Land Use Map Corrective Amendment as the Board finds the proposed Land Use Map correction will allow for the continuation of the existing uses that have been on the site for nearly 50 years.
- (2) Motion to table the proposed Future Land Use Map correction to allow further analysis of any issues raised by the Board, Staff, Applicant or the general public.

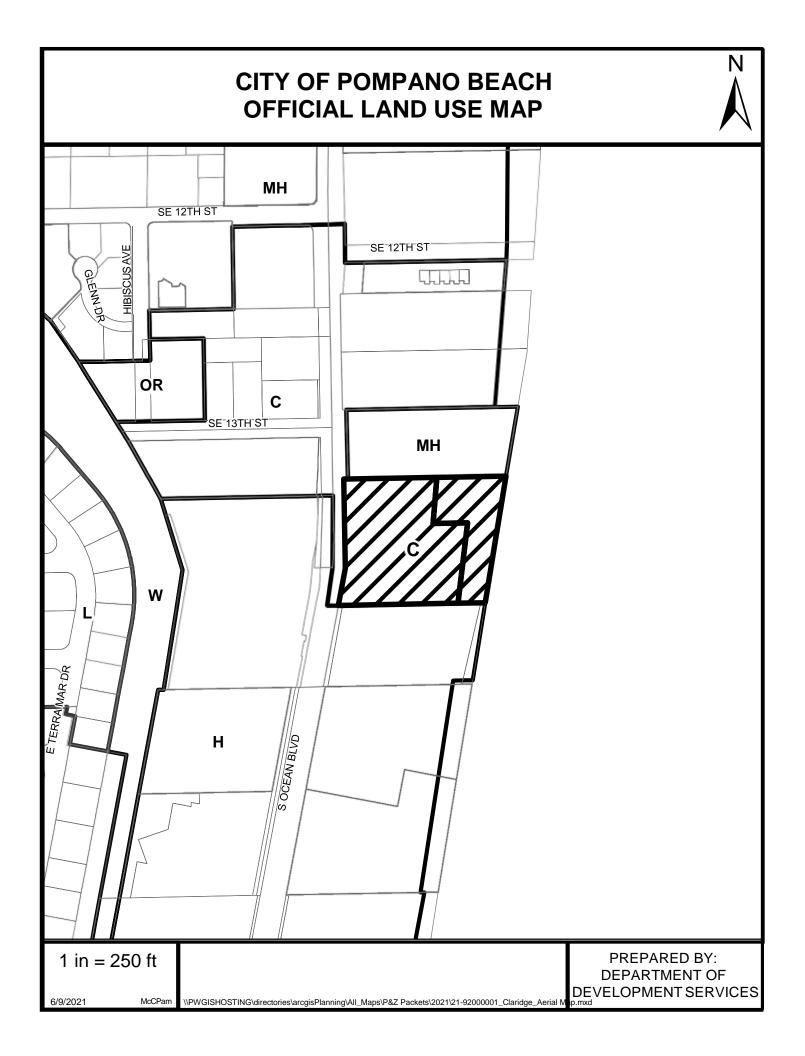
Staff recommends motion number # 1.

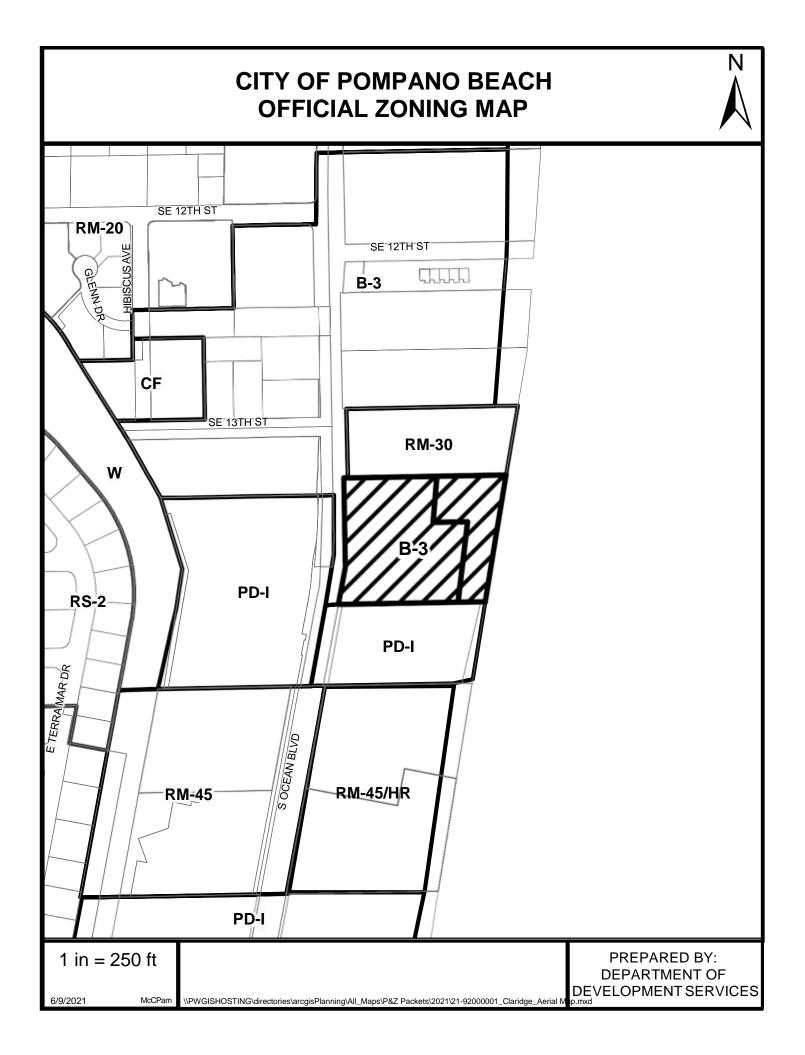


CITY OF POMPANO BEACH AERIAL MAP

Ν





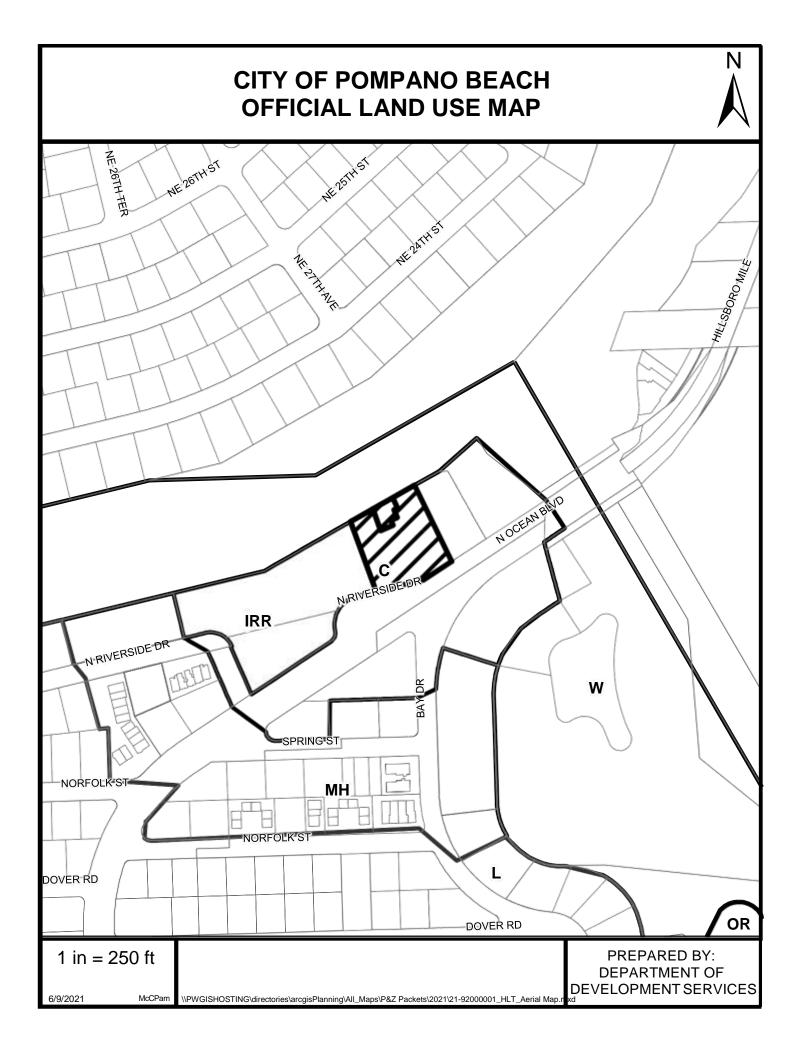


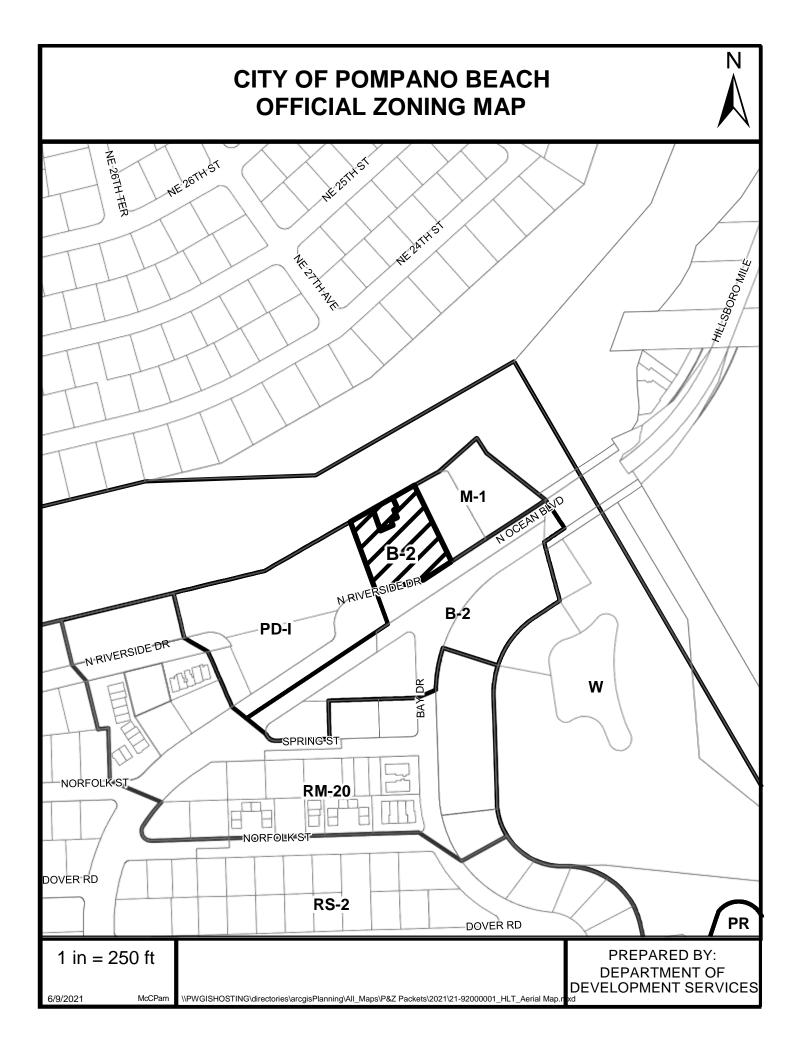
CITY OF POMPANO BEACH AERIAL MAP

Ν



6/9/2021





<u>LEGEND</u>

FOR LAND USE PLAN		FOR ZONING MAP		
<u>Symbol</u>	Classification Units/ Acre	<u>Symbol</u>	<u>District</u>	
		RS-1	Single-Family Residence 1	
	Residential	RS-2	Single-Family Residence 2	
		RS-3	Single-Family Residence 3	
L	Low (1-5 DU/AC)	RS-4	Single-Family Residence 4	
LM	Low- Medium (5-10 DU/AC)	RS-L	Single-Family Residence	
М	Medium (10-16 DU/AC)		Leisureville	
MH	Medium-High 16-25 DU/AC)	RD-1	Two- Family Residence	
Н	High (25-46 DU/AC)	RM-7	Multiple-Family Residence 7	
12	Irregular Density	RM-12	Multiple-Family Residence 12	
36	Irregular Density	RM-20	Multiple-Family Residence 20	
		RM-30	Multiple-Family Residence 30	
* C	Commercial	RM-45	Multiple-Family Residence 45	
CR	Commercial Recreation	MH-12	Mobile Home Park	
		B-1	Limited Business	
I	Industrial *	B-2	Neighborhood Business	
		* B-3	General Business	
Т	Transportation	B-4	Heavy Business	
		M-1	Marina Business	
U	Utilities	CR	Commerical Recreation	
		I-1	General Industrial	
CF	Community Facilities	I-1X	Special Industrial	
		O-IP	Office Industrial Park	
OR	Recreation & Open Space	M-2	Marina Industrial	
		то	Transit Oriented	
W	Water	PR	Parks & Recreation	
		CF	Community Facilities	
RAC	Regional Activity Center	PU	Public Utility	
		Т	Transportation	
LAC	Local Activity Center	BP	Business Parking	
		LAC	Local Activity Center	
DPTOC	Downtown Pompano	RPUD	Residential Planned Unit Dev.	
	Transit Oriented Corridor	PCD	Planned Commercial Development	
		PD-TO	Planned Development -	
	Number		Transit Oriented	
	、 、	PD-I	Planned Development - Infill	
. (Reflects the maximum total	RM-45 HR	Multiple-Family Residence 45	
	number of units permitted within		High-Rise Overlay	
	the dashed line	AOD	Atlantic Boulevard Overlay District	
		CRAO	Community Redevelopment Area	
			Overlay	
		NCO	Neighborhood Conservation	
			Overlay	
	* Existing	APO	Air Park Overlay	
	> Proposed	DP	Downtown Pompano Beach	
	· _ · _ · _ · _ · · · · · _ = ` - \cdot _ · _ · _ · _ · _ · _ · _ · _ · _ · _		Overlay	
			-	

*

>